

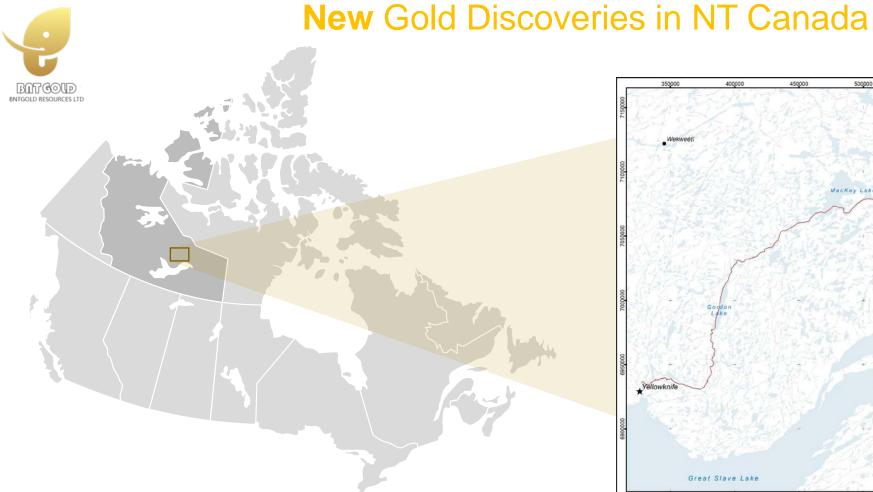
INVESTOR PRESENTATION

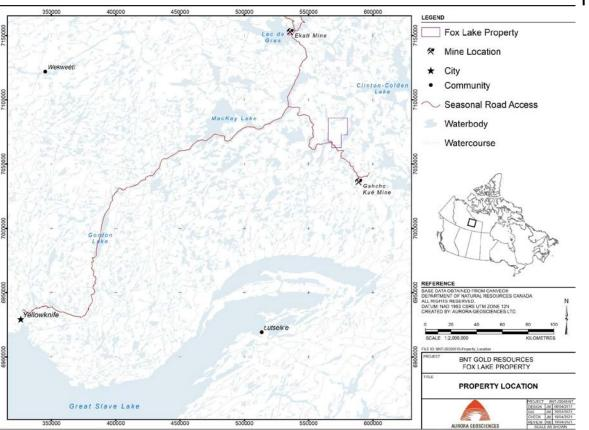
Fox Lake Gold Project



Cautionary Statement Regarding Forward Looking Information

Certain statements herein may contain forward-looking information within the meaning of applicable securities laws. Forward-looking information appears in a number of places and can be identified by the use of words such as "intends" or variations of such words and phrases or statements that certain actions, events or results "may", "could", "would", "might" or "will" be taken, occur or be achieved. Forward-looking information includes statements regarding the Company's exploration and development plans with respect to its properties and the estimate of mineral resources and are subject to such forward-looking risks, uncertainties and other factors which may cause the Company's actual results, performance or achievements, or industry results, to be materially different from any future results, performance or achievements expressed or implied by such forward-looking information. Such risks include metal price volatility, change in equity markets, the uncertainties involved in interpreting geological data, permitting and environmental, increase in costs and exchange rate fluctuations and other risks involved in the exploration and development industry. There can be no assurance that forward-looking information referenced herein will prove to be accurate, as actual results and future events could differ materially from those anticipated in such statements or information. Also, many of the factors are beyond the control of BNTGold Resources Ltd. Accordingly, readers should not place undue reliance on forward-looking information. All forward-looking information here in are qualified by this cautionary statement. The Company does not undertake to update such forward looking information except in accordance with applicable securities laws. Technical aspects on this presentation have been reviewed and approved by the Company's consultant of Exploration, Dave White P.GEO designated as a Qualified Person under National Instrument 43-101.





Location

280 km to the North-East of Yellowknife, NWT Adjacent to Snap Lake & Gahcho Kué diamond mines

Winter road passes by the Gahcho Kué mines



Attractive Asset Fox Lake Property in NT, Canada

LOCATION & INFRASTRUCTURE

Canadian mining jurisdiction with infrastructure and flat topography

LARGE PROPERTY

100% owned 146 sq Km Property

HIGH GRADE CORE

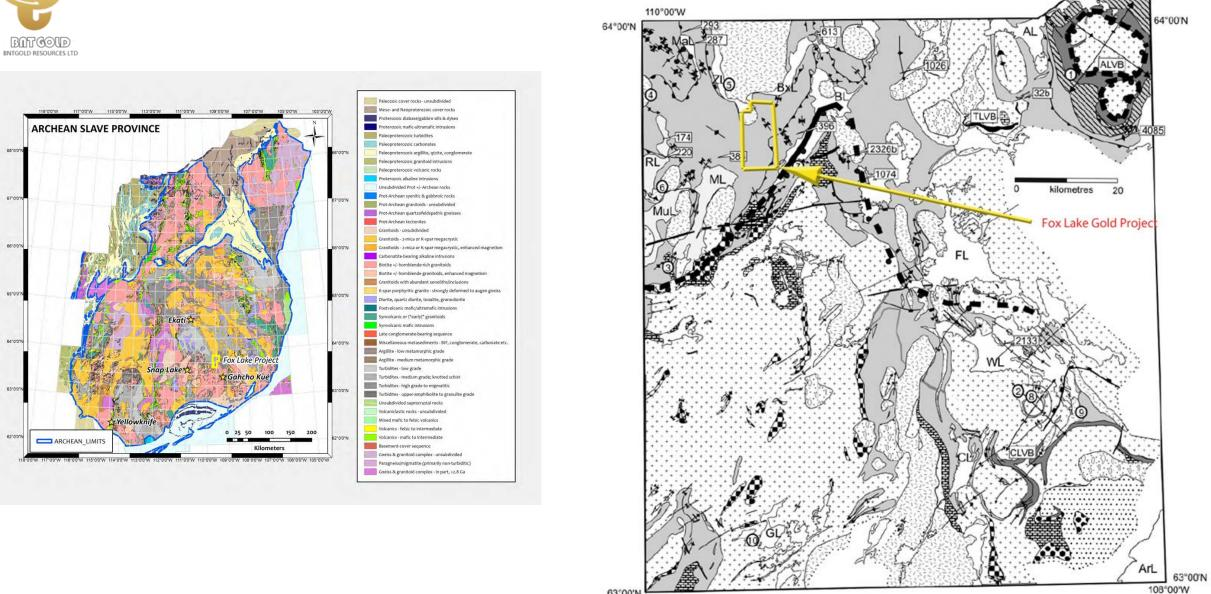
Twelve out of fifteen historical diamond drill holes in 1959 showed gold mineralization, and some of them contained visible gold. Gold assay value from these drill holes was up to 148 g/t.

GROWTH POTENTIAL

Fox Lake-open along strike and at depth and 5 additional project potential

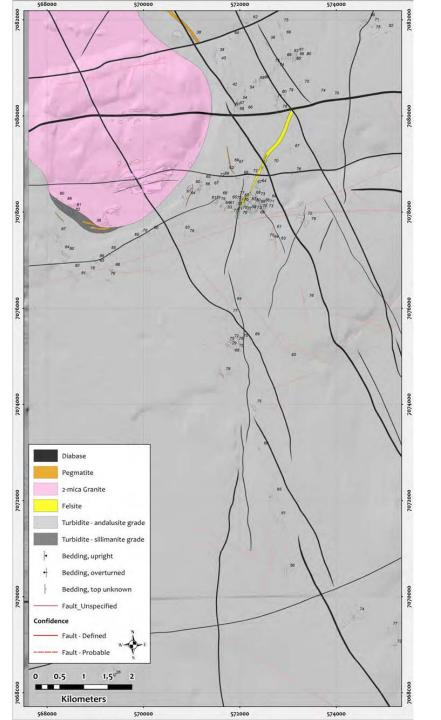
Further undrilled prospective targets on property

Simplified geological map of the Fox Lake Property



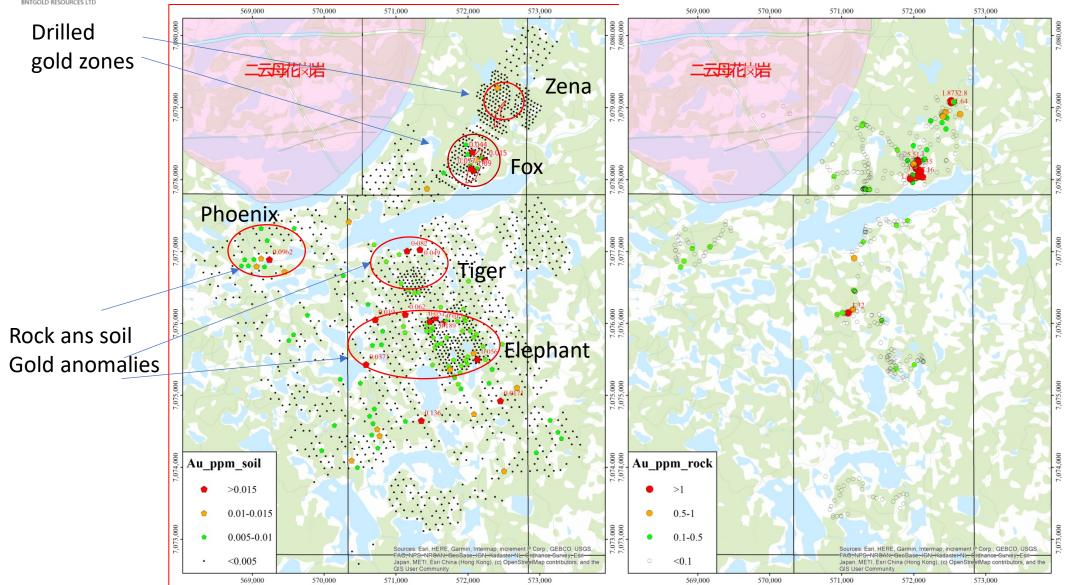


- All significant occurrences, including visible gold, are associated with quartz veining in felsite and the immediately adjacent metaturbidites. The felsite occurs in a zone of multiple intrusions.
- Stockwork quartz veins and veinlets. These veins possess thin albitic alteration halos.
- Pegmatite veins and veinlets: Composed of clear to grey quartz, large K-spar megacrysts, and micaceous clots.
- The key characteristics of these ores are a low sulfide content, association with reduced ore mineral assemblages, and metal assemblages of Au>Ag, Bi, As, and W



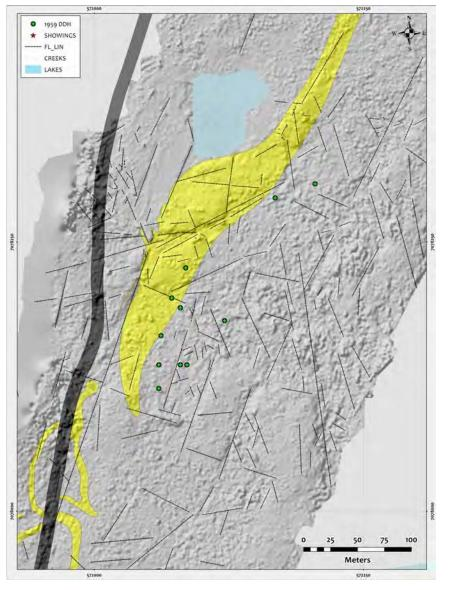


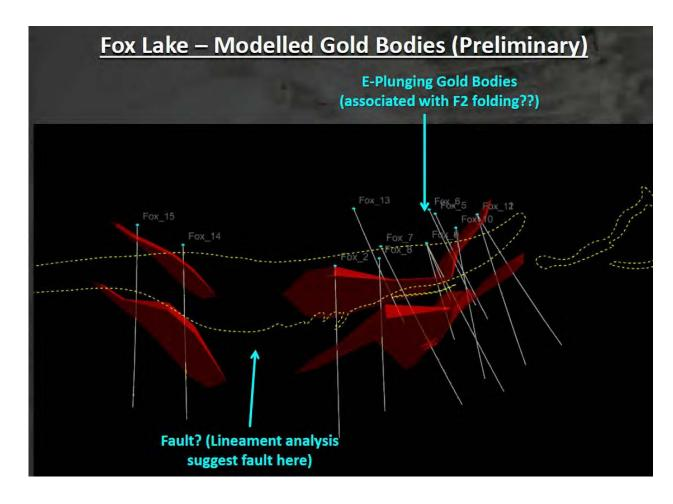
5 Gold Targets were Identified by Geochemical surveys





Historical Drilling at one of 5 Targets in 1959







DDH intersections 15m@7.36g/t and 28m@0.39 g/t

Drill Hole	Core Interval (footage)	Core width (cm)	Gold Assay		Drill Hole
Fox 3	95-96 ft	30	2.86 oz./T 89.37 g/t		Fox 7
Fox 4	164.2- 165.7 ft	46	2.08 oz./T 65 g/t		Fox 9
Fox 5	58.4-59.1	21	0.78 oz./T		Fox 11
	ft		24.37 g/t		Fox 13
Fox 7	203.5- 204.5 ft	30	0.34 oz./T 10.62 g/t	-	Fox 14
Fox 7	230.5-232 ft	46	1.24 oz./T 38.75 g/t	-	Fox 15
Fox 7	240.5- 241.8 ft	39	4.74 oz./T 148.12 g/t	-	Zena 1
Fox 7	244.3- 245.3 ft	30	1.96 oz./T 61.25 g/t		Zena 4

Drill Hole	Core Interval (footage)	Core width (cm)	Gold Assay
Fox 7	249.3- 250.3 ft	30	4.02 oz./T 125.62 g/t
Fox 9	239.2- 240.7 ft	46	0.56 oz./T 17.5 g/t
Fox 11	17-18.5 ft	46	0.26 oz./T 8.12 g/t
Fox 13	285.5- 287.5 ft	61	0.52 oz./T 16.25 g/t
Fox 14	20.5-21.5 ft	30	0.3 oz./T 9.37 g/t
Fox 15	29-30.4 ft	43	0.24 oz./T 7.5 g/t
Zena 1	101-102 ft	30	2.08 oz./T 65 g/t
Zena 4	150.8- 152.8 ft	61	0.82 oz./T 25.62 g/t

Fox 2	1.13 g/t	@ 5.73 m			
Fox 3	1.63 g/t	<u>@ 18.75 m</u>			
Fox 4	7.51 g/t	@ 4.11 m			
Fox 5	0.91 g/t	@ 6.37 m			
Fox 6					
Fox 7	7.36 g/t	@ 15.03 m	and	0.39 g/t	@ 28.86 m
Fox 8	0.83 g/t	@ 18.53 m			
Fox 9	0.49 g/t	<u>@ 48.37 m</u>			
Fox 11					
Fox 12					
Fox 13	6.64 g/t	@ 2.29 m			
Fox 14	0.29 g/t	@ 20.27 m			
Fox 15	0.54 g/t	@ 11.28 m			
G1	21.98 g/t	@ 0.91 m			
G2					
G3					
G4A					
G4B	4.00 g/t	@4.27 m			



1948

1959

2003

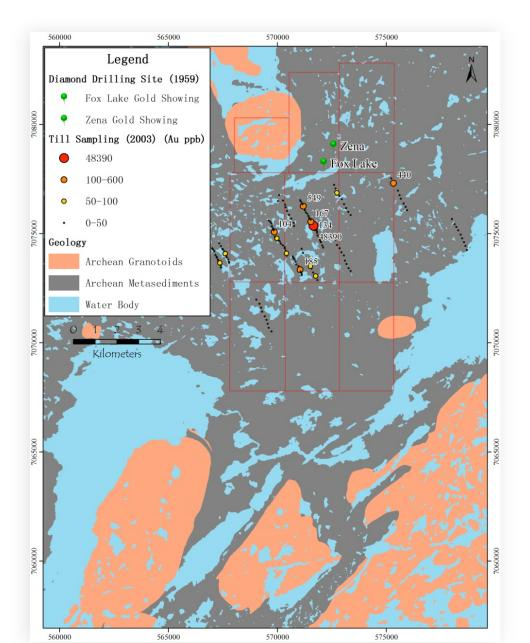
Placer Au in till sample @ 48.39g/t

Historical Work

J.D. Williamson discovered the first gold mineralization in the Fox Lake area.

Consolidated Northland Mines Ltd. drilled 15 holes totaling 1494 meters at the Fox Lake showing, where 12 holes showed gold. North Golderest Mines Ltd. drilled 5 holes totaling 522 meters at the Zena showing.

SouthernEra Resources Ltd. carried out diamond exploration in the area. One of their till samples south of the Fox Lake water body returned gold value of ${\sim}48~{\rm g/t.}$





BNTGold Exploration of Summer 2016--2020

Investigation of Mineralization Hongzhi Li, PhD, P.Geo. & Linglin Chu, MSc, P.Geo.

Mineralization outcrops and boulders were mapped, for the purpose of studying the relationship between the Fox Lake gold showing and the Zena gold showing, which outlined a NNE trending gold mineralization belt, including both Fox Lake and Zena gold showings. 95 rock samples, 10 hand specimen, and 14 till samples were collected during this investigation.

Geological Mapping Mike Stubley, PhD & Aurora Geosciences

A ${\sim}1.2$ km long and ${\sim}60$ m wide aplite vein, relating to gold mineralization, was mapped and traced up to 5.3 km. This vein cross cut the bedding of metasedimentary rocks in low angle.

Rock, Soil, Till, & Vegetation Samplings Aurora Geosciences

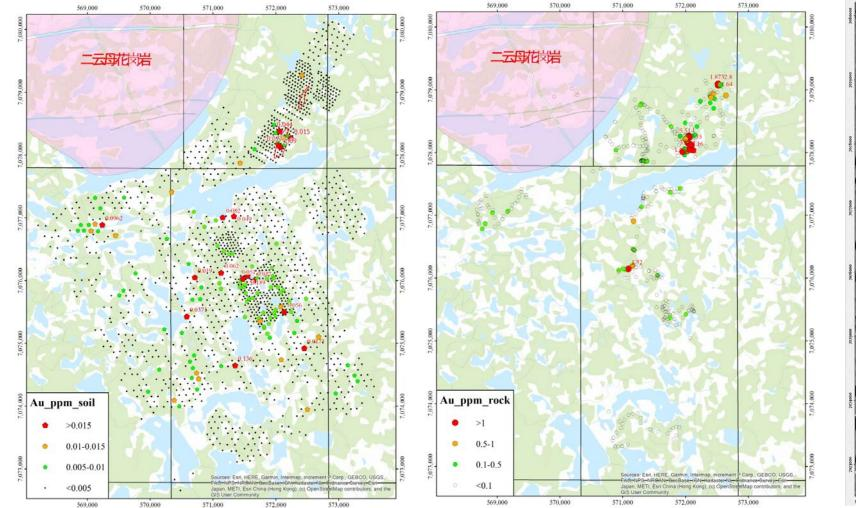
150 soil samples, 108 till samples, 108 vegetation samples, and 21 mud-boil samples were collected covering the Fox Lake gold showing in 2016.104 rocks and 850 soils in 2017 plus 264 rock, 650 soils taken in 2019.

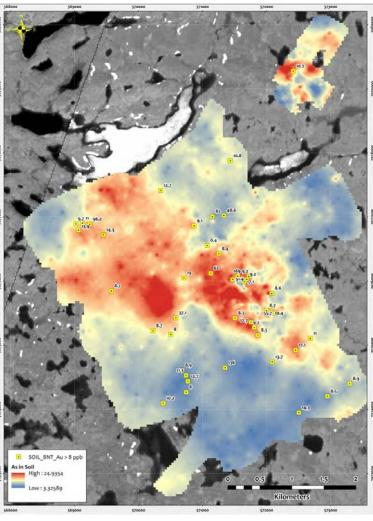
Ground Geophysics Aurora Geosciences

Ground magnetic and VLF EM surveys with the total length of 124 km covered both Fox Lake and Zena showings, as well as twelve 400 m long IP survey lines.

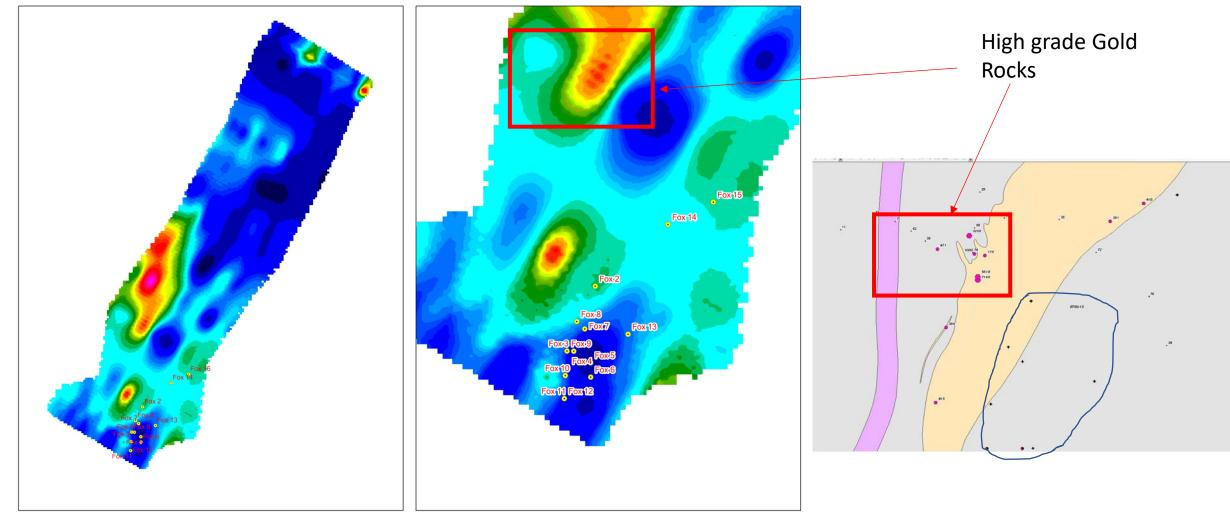


20+ sq km Gold Mineralization Field Identified











Conclusions



Nearby diamond open pit mine offers excellent transportation and energy infrastructure for the project.

carefully assembled by a worldrenowned gold experts.

team with excellent knowledge of regional geology and a history of discovery in the district.

Multiple gold & diamond targets extending to 3.5km in length, multiple chances to make an economic discovery.

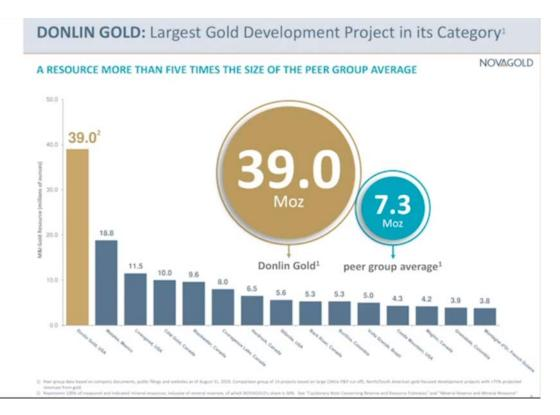
8



Fox Lake Gold Project Compares with 1100 T Gold project: Donlin Gold, Alaska, USA



Similar Gold Deposit Donlin in Alaska, USA contained more than 1100 tonnes (39 Moz) of gold

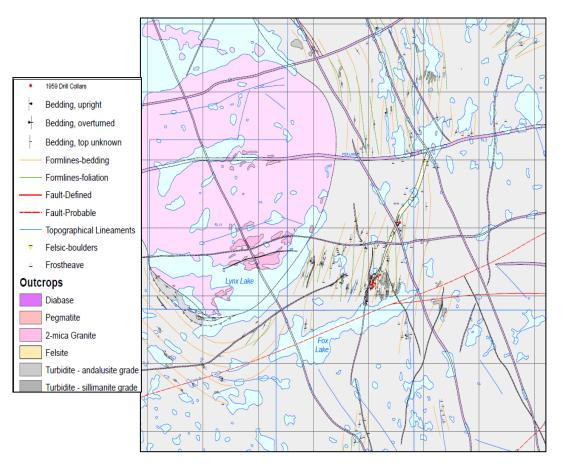


Mineralization Features	Donlin Gold (~39 M Oz)	Fox Lake Gold Project
Parent intrusions are metaluminous, subalkalic intrusions of intermediate to felsic composition	yes	Granite Intrusion at the NW corner of the property is neutral to acidic aluminous intrusive rocks
Carbonic hydrothermal fluids were responsible for mineralization	yes	Carbon-rich hydrothermal fluid from magma
A metal association that variably combines gold with elevated Bi, W, As, Te, and/or Sb and low concentrations of base metals	Au-Ag-W-Hg- As-Sb-U	Au-Bi-W-As-Ag-U-P low Cu、 Pb、 Zn In Rock samples
A low average sulphide mineral content, generally <5 vol. %, and a relatively reduced ore mineral assemblage that typically comprises arsenopyrite, pyrrhotite, and pyrite, and lacks magnetite or hematite	yes	The sulfide in the cores is generally less than 5%. The mineral composition of the rocks has reducing characteristics. The minerals are arsenopyrite , pyrrhotite and pyrite, and the magnetite and hematite are missing
Weak hydrothermal alteration near the deposit	yes	Alteration products are muscovite- sericite-chlorite
A tectonic setting well inboard of inferred or recognized convergent plate boundaries	yes	In board of the Slave craton, off north from the convergence edge activity
Found in magmatic provinces best or formerly known for tungsten and/or tin deposits	yes	found lot of rocks with Tungsten up to 0.78% of WO3



Similar Parent Intrusions Nearby

Fox Lake Gold



543000 539,000 540,000 541,000 542000 6881000 Legend Blue Porphyry (RDXB) Aphanitic Porphyry (RDA) Lath Rich Porphyry (RDXL) Crystalline (Crcwded) Porphyry (RDX) Fine Grained Porphyry (RDF) S6879800 No Deta Greywacke Siltstone/Shale Rich Domains Thrust Faults ----- Anticline Syncline Contour Lines (10m) 6880000 Prospect Boundaries Airstrip 6879000 6879000 No Data 20 46 500 Meters 500 539000 540000 541000 542000 543000

Donlin Gold



A Similar metal association Au>Ag, Bi, As, W and low Cu

(Assayer's Use) V408520 V408520 (Assayer's Use)

V408520 PHYLLITE LIMONITE,SILIFICATION,BROWN COLOR

Au	<mark>4.95 g/t</mark>
Bi	<mark>13 ppm</mark>
As	<mark>4570 ppm</mark>
W	<mark>290 ppm</mark>
<mark>Cu</mark>	196 ppm

Field work from John li Ph D and Linglin Chu PGeo Assay From ALS 2016



V408510 PHYLLITE LIMONITE,SILIFICATION,BROWN COLOR

Au	<mark>1.45g/t</mark>		
Bi	<2 ppm		
As	22 ppm		
W	<mark>1690 ppm</mark>		
Cu	17 ppm		

Field work from John li Ph D and Lingling Chu PGeo Assay From ALS 2016

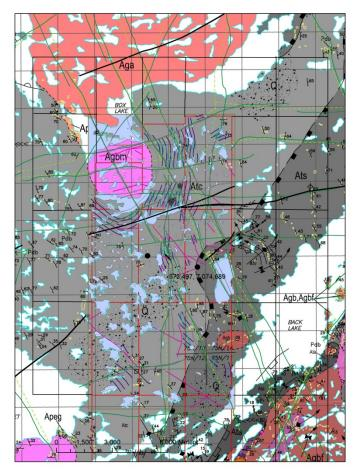
Rock of Au>Ag, Bi, As, W and low Cu

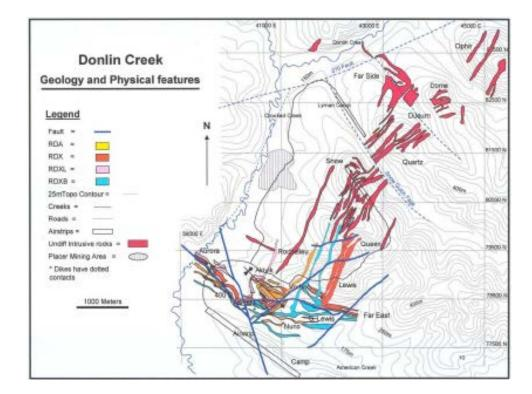




Gold Deposits located at the Thrusted Faults Zone

Fox Lake Gold Project_Faults)

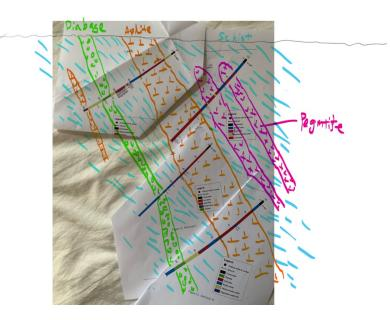


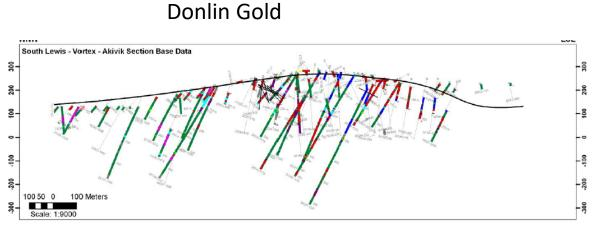


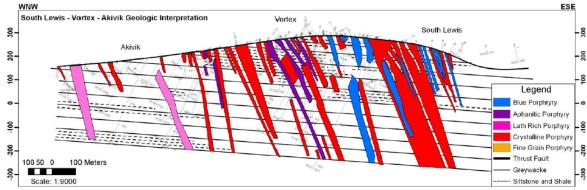


Gold Deposits distributed in veins

Fox Lake Gold







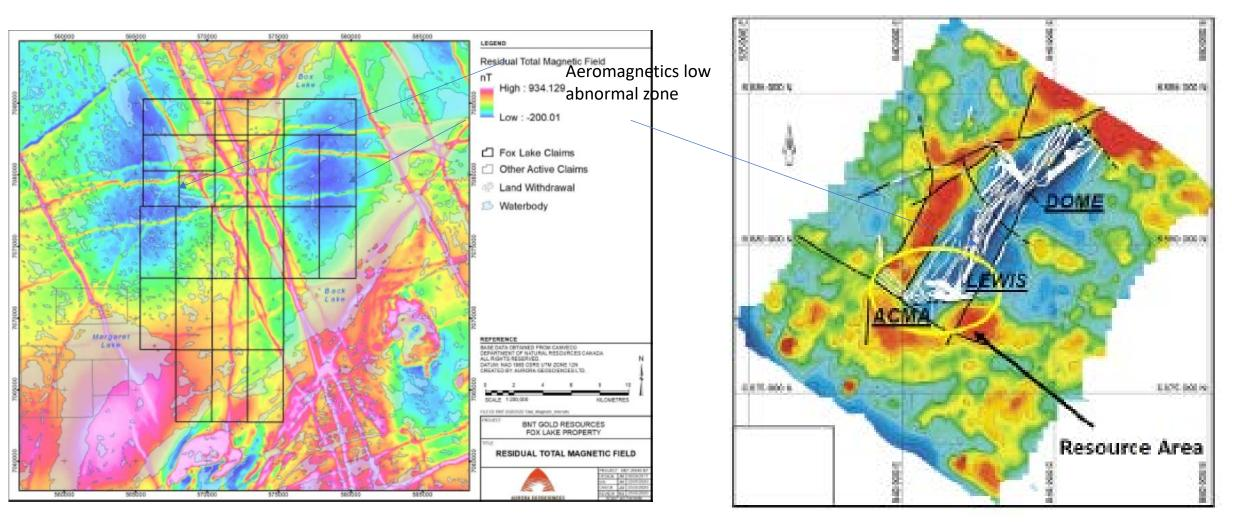
105



Aeromagnetics low nearby from NWT geological survey

Foxlake project:

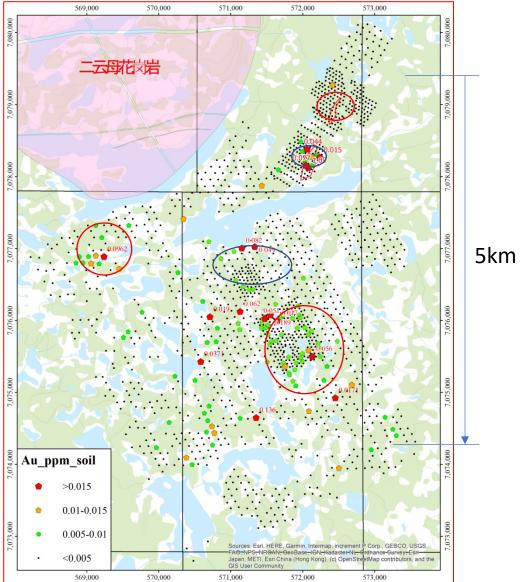
Donlin gold project (39 Million OZ):





Similar Zie of Gold Deposits

Fox Lake Gold 5km long



Donlin Gold 8km in length

DONLIN GOLD: Excellent Exploration Potential

SUBSTANTIAL EXPLORATION UPSIDE POTENTIAL ALONG THE 8 KM-LONG MINERALIZED TREND – THE NEXT BIG GOLD DISCOVERY COULD BE AT DONLIN GOLD

- From 2006 to 2011, M&I resources increased <u>135%</u> (16.6Moz¹ to 39.0Moz²) through a well-executed exploration program
- Reserves and resources are contained within just 3 km of an 8 km-long mineralized trend
- Inferred mineral resource: 6Moz of gold (92M tonnes grading 2.02 g/t Au) mainly inside the reserve pit³
- Future exploration potential exists to expand current resource along strike and at depth



NOVAGOLD

MA and Lewis, as shown above, represent the reserve pit from the Second Updated Feasibility Study.

Represents respond and individual mount insures pressured in Water Accord by EAS-ECCLD and Lagoretaria by a part included and parts and insures pressured and individual mount insures pressured and individual mount insures pressured and parts of mount insures pressured and parts and mount insures instanced Beneficial and parts and mount insures and parts and mount instance Beneficial and parts and mount instance Beneficial and parts and mount insures and parts and parts and parts and mount insures and parts and parts

Reprint 2015 of the second and induced thread a second a second and the second and





BNTGold Resources LTD <u>www.gtgoldresources.com</u> Email:li2992@yahoo.ca Tel: +1-604-9986609